

KS4 GEOGRAPHY



Coastal Processes and Landforms





These icons indicate that teacher's notes or useful web addresses are available in the Notes Page.



This icon indicates that the slide contains activities created in Flash. These activities are not editable.

For more detailed instructions, see the Getting Started presentation.

• How do waves operate?

- What are sub-aerial processes and why are they important?
- What processes of erosion operate at the coast?
- What landforms are created by erosion?
- What processes of transport operate at the coast?
- What landforms are created by deposition?

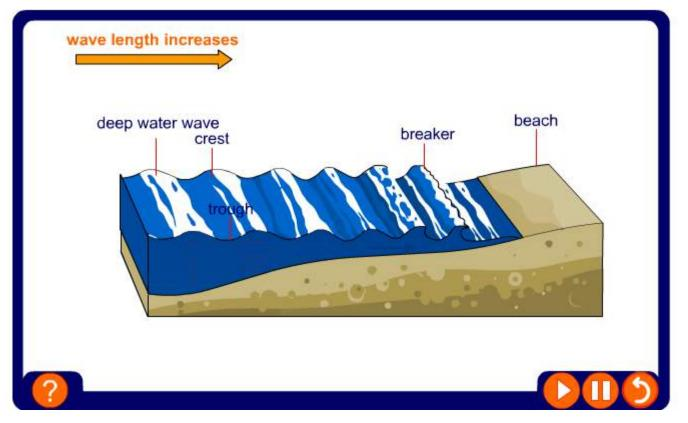




Why do waves break?



Waves are the result of the wind blowing over the sea. As they approach land they break.




The bottom of the wave touches the sand and slows down due to increased friction. The top of the wave becomes higher and steeper until it topples over.



3 of 43

Swash and backwash





Note: Backwash is always at right angles to the beach



4 of 43

Wave energy depends on the **fetch**, the **strength** of the wind and the length of **time** over which the wind has blown.

fetch = the distance over which the wind has blown



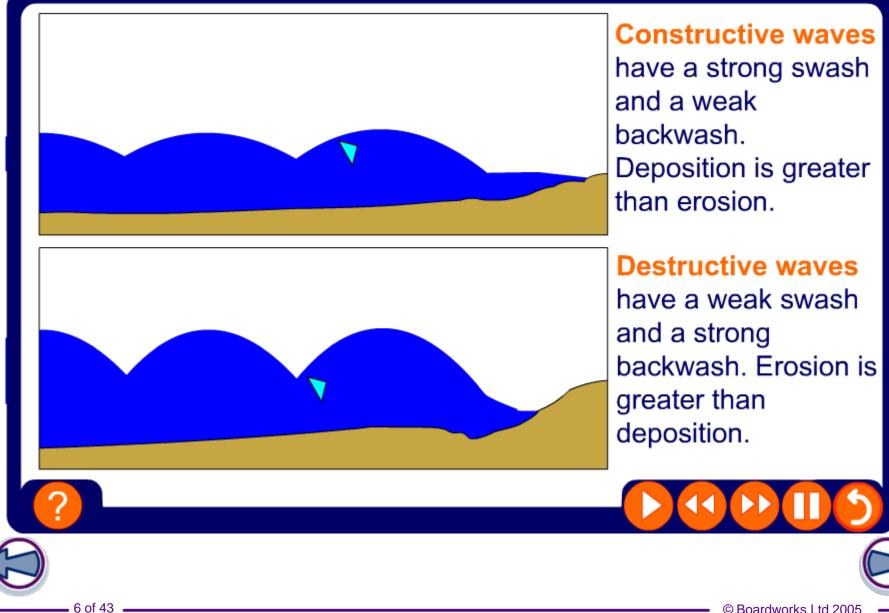
Look at an atlas or a wall map to find out the largest fetch around the British Isles.



board









Are you up to speed on your waves?

Read the definition at the bottom and then 'shoot' the right answer... press start to begin.





- How do waves operate?
- What are sub-aerial processes and why are they important?
- What processes of erosion operate at the coast?
- What landforms are created by erosion?
- What processes of transport operate at the coast?
- What landforms are created by deposition?





What are sub-aerial processes?



The coast is the narrow zone between the land and the sea.

It is worth remembering that the landscape will be influenced by processes on the land as well as the sea.

Sub-aerial processes include weathering and mass movement. These processes operate on the cliff face to weaken it and provide material for coastal erosion.

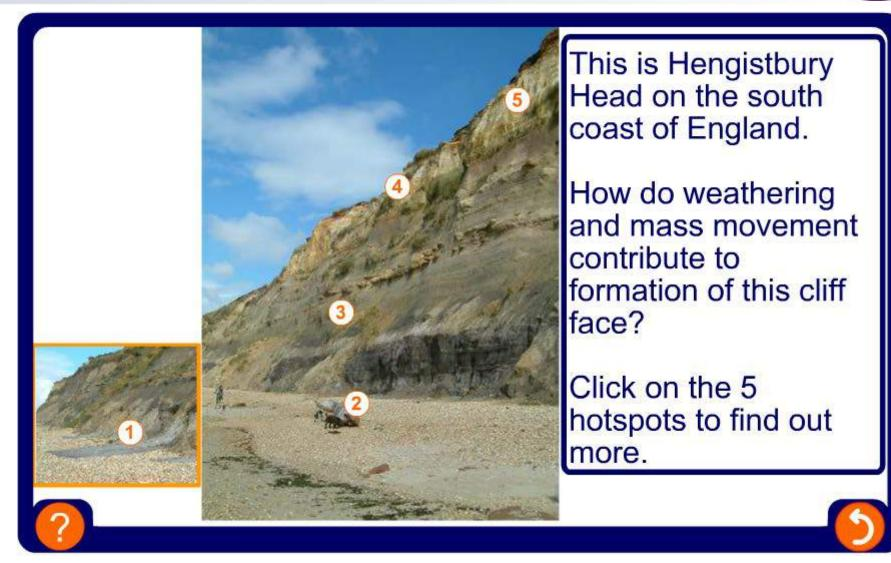




0

Impact of sub-aerial processes











- How do waves operate?
- What are sub-aerial processes and why are they important?
- What processes of erosion operate at the coast?
- What landforms are created by erosion?
- What processes of transport operate at the coast?
- What landforms are created by deposition?





Processes of erosion







Attrition

Materials carried by the waves bump into each other and so are smoothed and broken down into smaller particles.

Hydraulic action

This process involves the force of water against the coast. The waves enter cracks (faults) in the coastline and compress the air within the crack. When the wave retreats, the air in the crack expands quickly, causing a minor explosion. This process is repeated continuously.

Corrosion

This is the chemical action of sea water. The acids in the salt water slowly dissolve rocks on the coast. Limestone and chalk are particularly prone to this process.

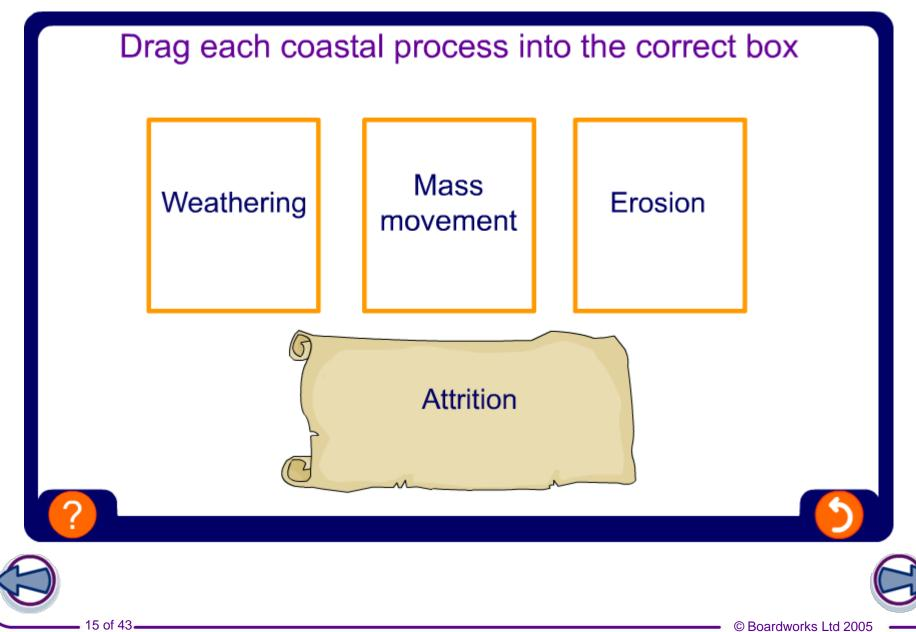
Abrasion/Corrasion

This is the process by which the coast is worn down by material carried by the waves. Waves throw these particles against the rock, sometimes at high velocity.





board



¹⁵ of 43

- How do waves operate?
- What are sub-aerial processes and why are they important?
- What processes of erosion operate at the coast?
- What landforms are created by erosion?
- What processes of transport operate at the coast?
- What landforms are created by deposition?

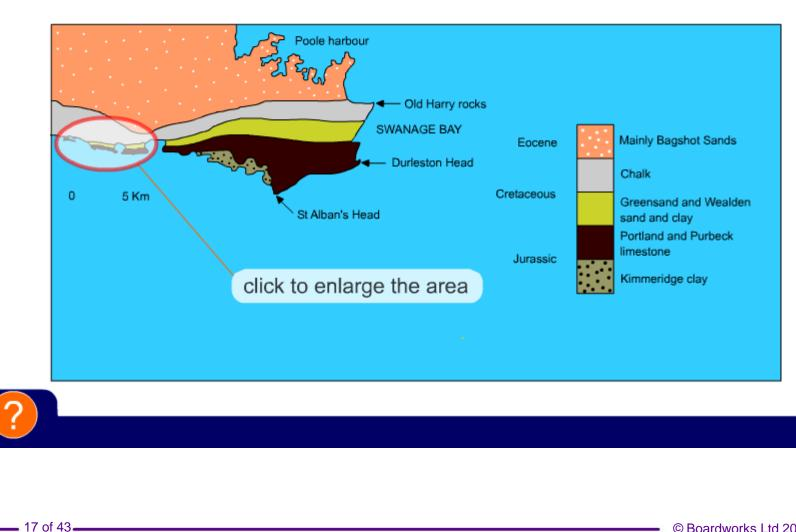




Dorset coastline




Geology of Dorset



Landforms of coastal erosion





1) Headlands and Bays

- 2) Cliffs and Wave Cut Platforms
- 3) Caves, Arches, Stacks and Stumps

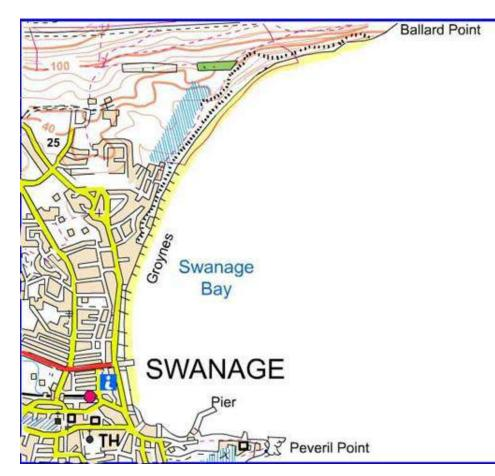


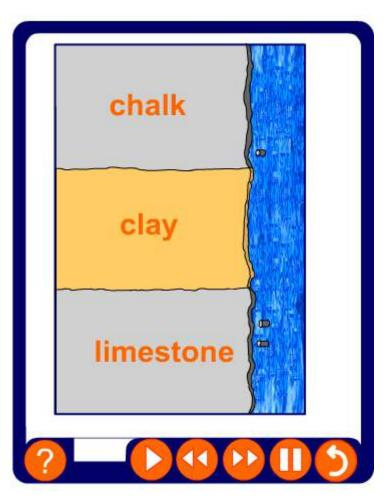




Swanage Bay



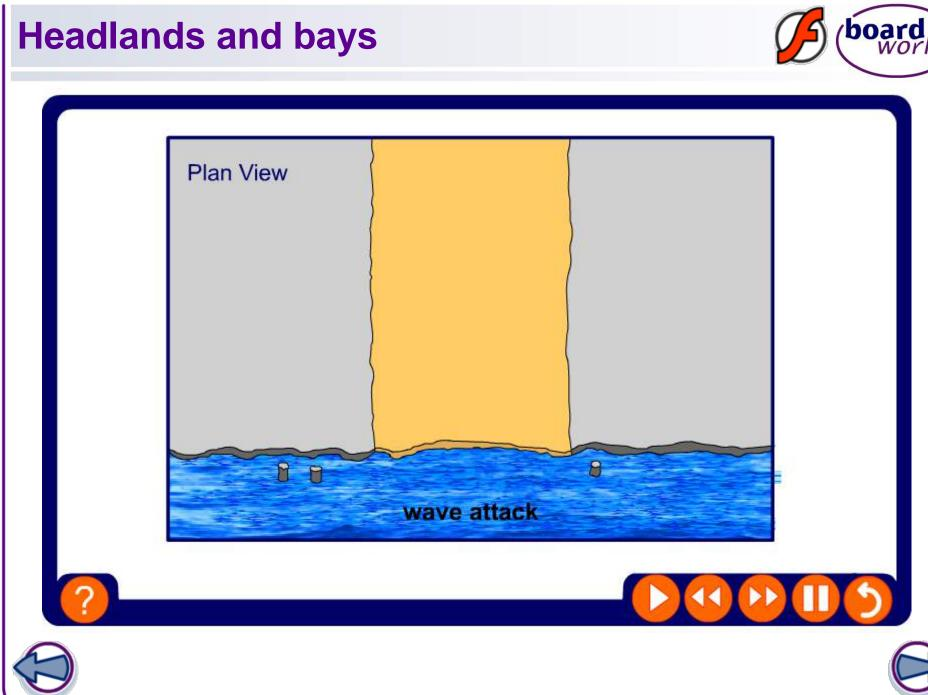




An example of headlands and bays on the Dorset coastline.



• 19 of 43



20 of 43

© Boardworks Ltd 2005

KS




Task: Headlands and Bays

- Read page 122 of Nat 4/5 text book
- Copy figure 6.6 into your notes
- Copy the 6 bullet points describing the formation of headlands and bays.



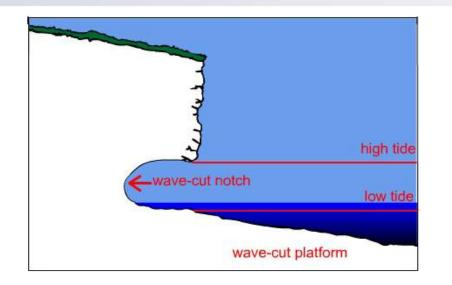
21 of 43.





Wave-cut platform







- The waves attack the base of the cliff through the processes of abrasion, corrosion, hydraulic action and attrition.
- Over time the cliff will be undercut and a wave-cut notch is formed.
- Eventually the cliff becomes unstable and collapses. Further cliff retreat will form a wave-cut platform.





Task: wave cut platform

- Read page 121 and 122 of Nat 4/5 text book
- Copy figure 6.4 into your notes
- Copy the 7 bullet points describing the formation of wave cut platforms.



24 of 43.



Caves, arches, stacks and stumps

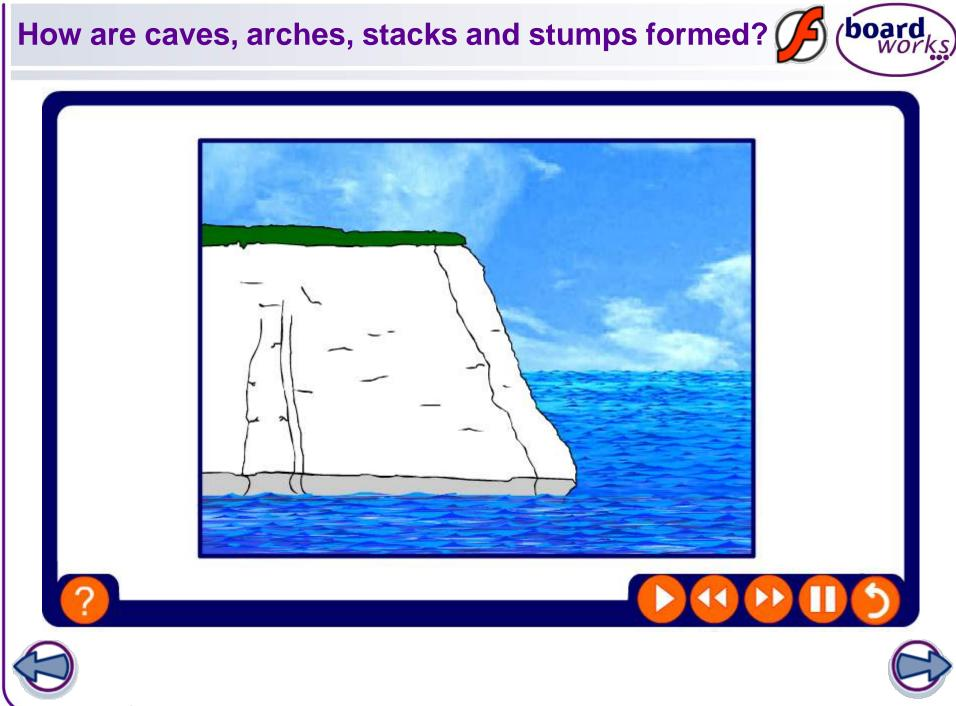


Can you identify this famous Scottish Landmark?



What do you think formed this feature??





26 of 43

Caves, arches, stacks and stumps



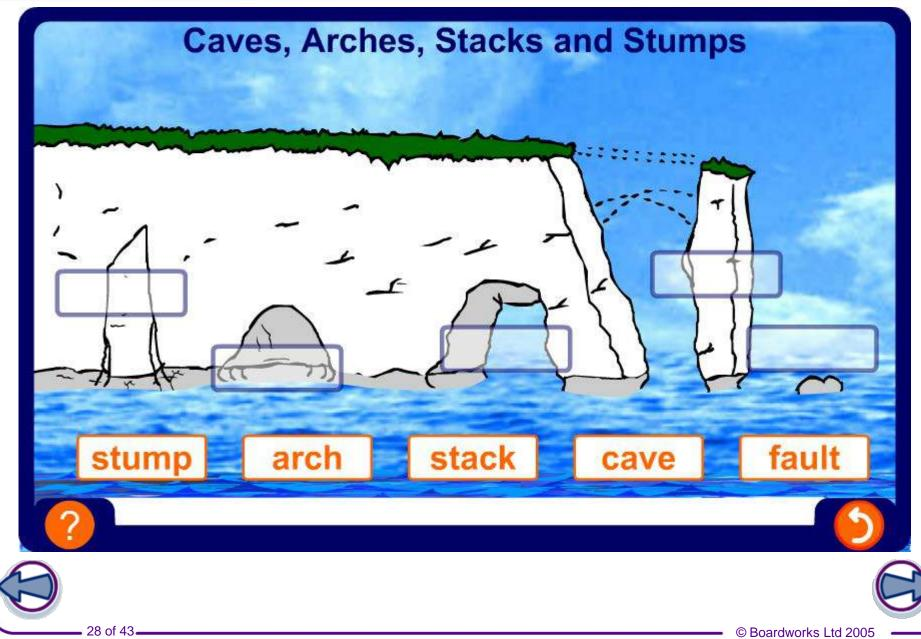




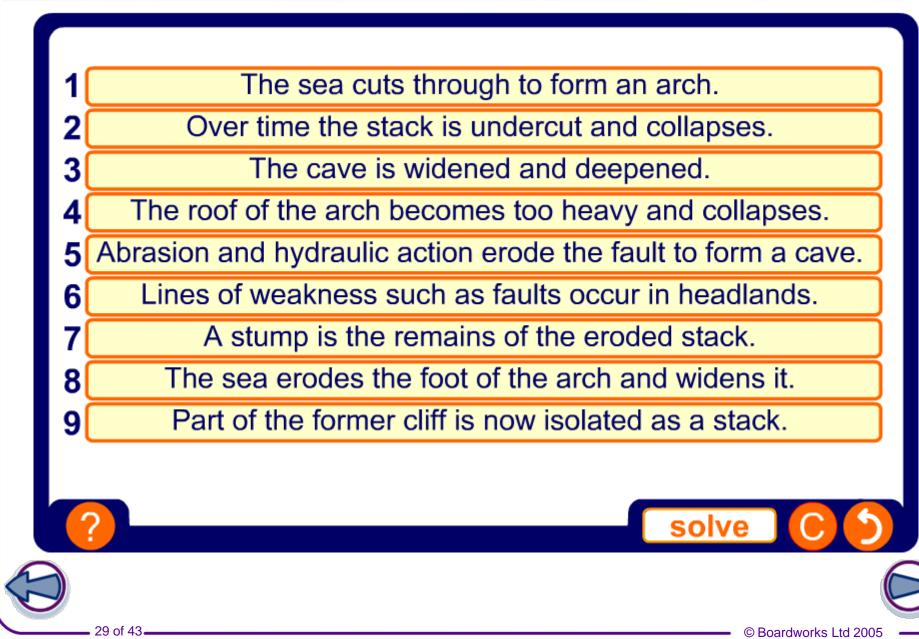


Caves, arches, stacks and stumps











Task: Caves, Arches and Stacks

- Read page 123 and 124 of Nat 4/5 text book
- Copy figure 6.7 into your notes
- Copy the 9 bullet points describing the formation of caves, arches and stacks.



30 of 43.



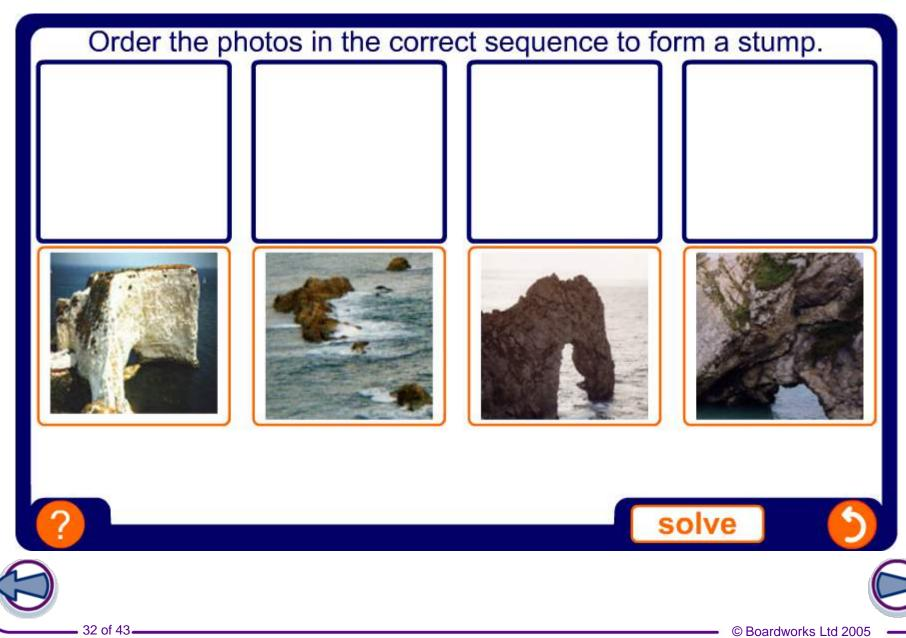





- 31 of 43-

If these photos were taken of one headland over time, which of these landforms would be the first to be formed?





- How do waves operate?
- What are sub-aerial processes and why are they important?
- What processes of erosion operate at the coast?
- What landforms are created by erosion?
- What processes of transport operate at the coast?
- What landforms are created by deposition?





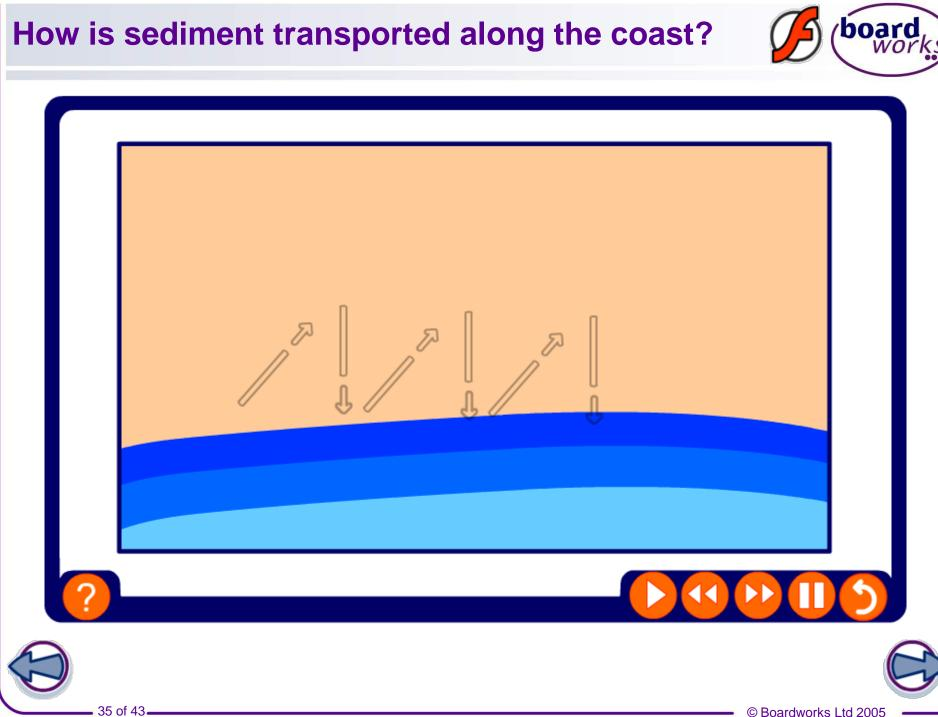
How is sediment transported along the coast?







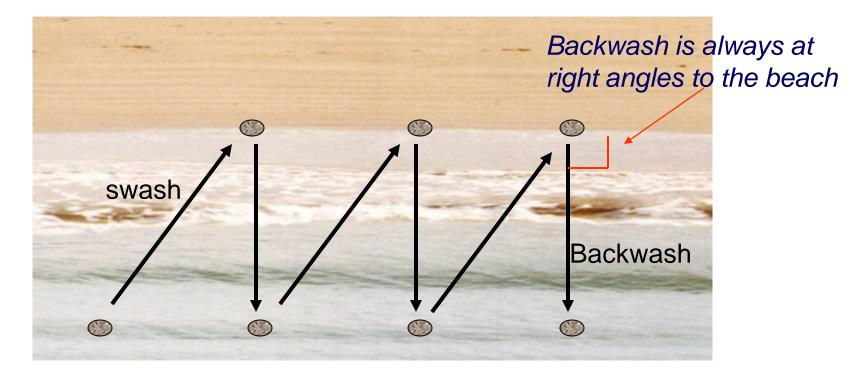




Longshore drift



Direction of movement



This movement of sediment along the coastline is called **longshore drift**.





- 1) Read the information of Page 100-101 (Geog.Scot 1) on Coastal Erosion and Transport.
- 2) In you jotters, draw a diagram to explain how Longshore drift moves stones and sand along a beach.
- 3) What influence does the Wave Direction have on the movement of particles?



37 of 43-



Examination question



Study the photograph of Swanage Beach.



What is longshore drift?

Add an arrow to the photo to show which direction longshore drift is operating in.

Draw your own diagram to explain how longshore drift operates.





- How do waves operate?
- What are sub-aerial processes and why are they important?
- What processes of erosion operate at the coast?
- What landforms are created by erosion?
- What processes of transport operate at the coast?
- What landforms are created by deposition?





Landforms of coastal deposition



- 1) Beaches
- 2) Spits
- 3) Tombolos and Bars









Beaches form in sheltered environments, such as bays. When the swash is stronger than the backwash, deposition occurs.

Sometimes sand from offshore bars can be blown onto the shore by strong winds.

In such cases dunes may form – such as at Studland on the Dorset Coast.









How are spits formed?





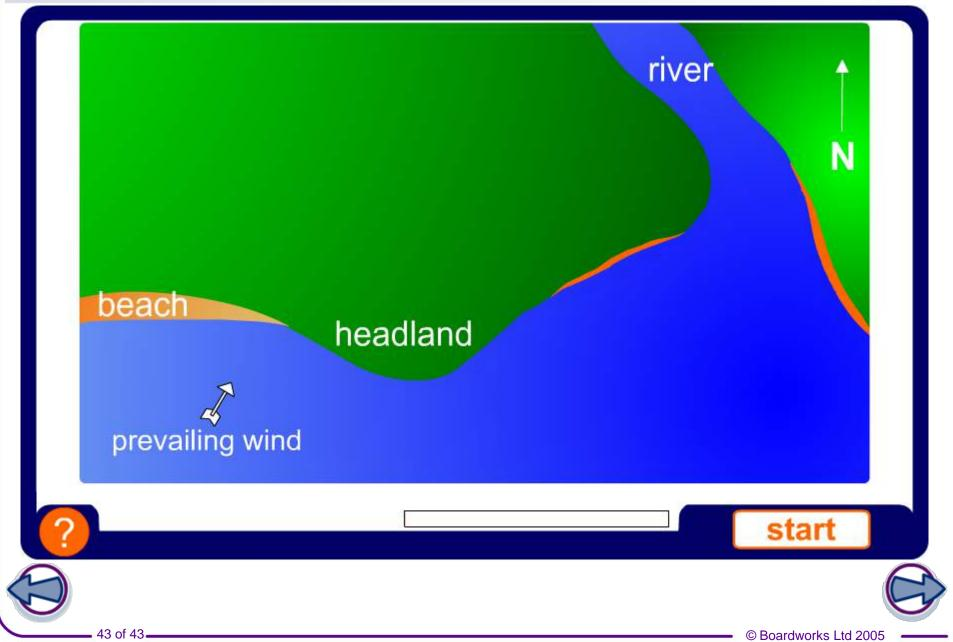


 \bigcirc

© Boardworks Ltd 2005

How are spits formed?















Photographer Rod Barratt





/hoard

How are spits formed?



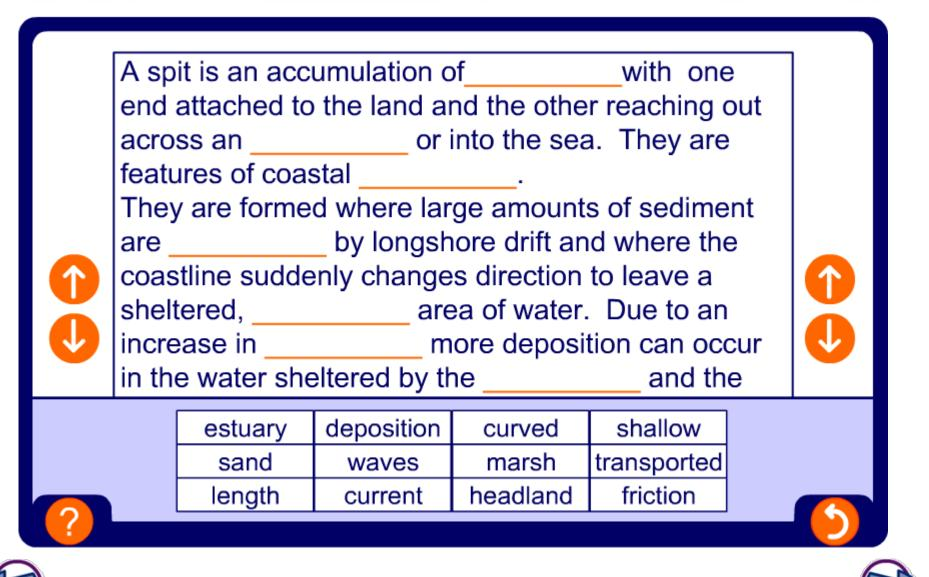






© Boardworks Ltd 2005



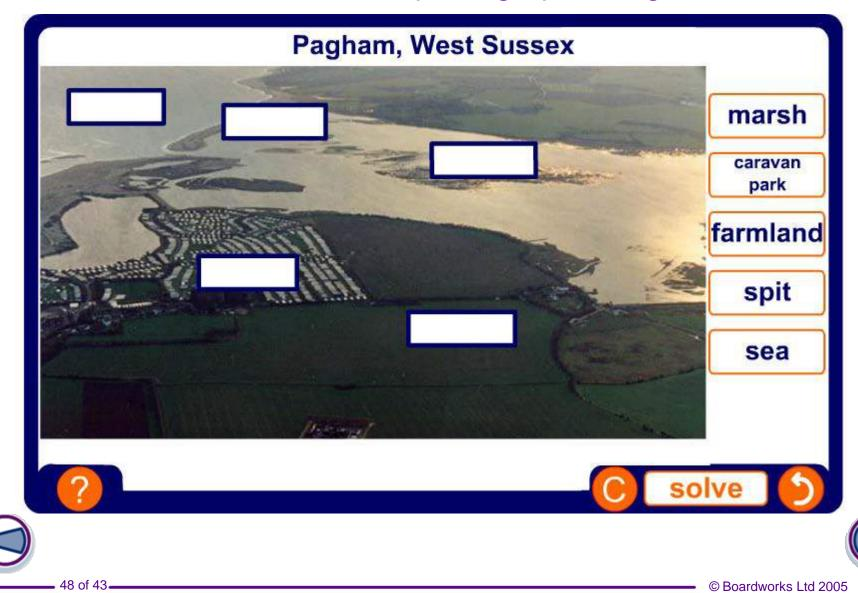


© Boardworks Ltd 2005

Pagham, West Sussex



Sketch and annotate this aerial photograph using the words below.

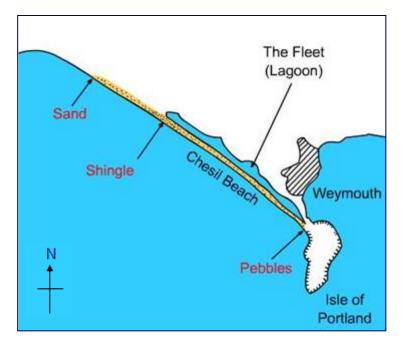


What is a tombolo?



If a spit joins the mainland to an island it is called a **tombolo**.

At Chesil Beach in Dorset, the mainland is joined to the Isle of Portland.









C

(board works)











© Boardworks Ltd 2005 -----


51 of 43

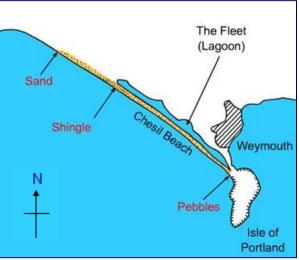
Chesil Beach

Х



Study the photograph.





Portland

52 of 43

From what direction was the photograph taken?

Y



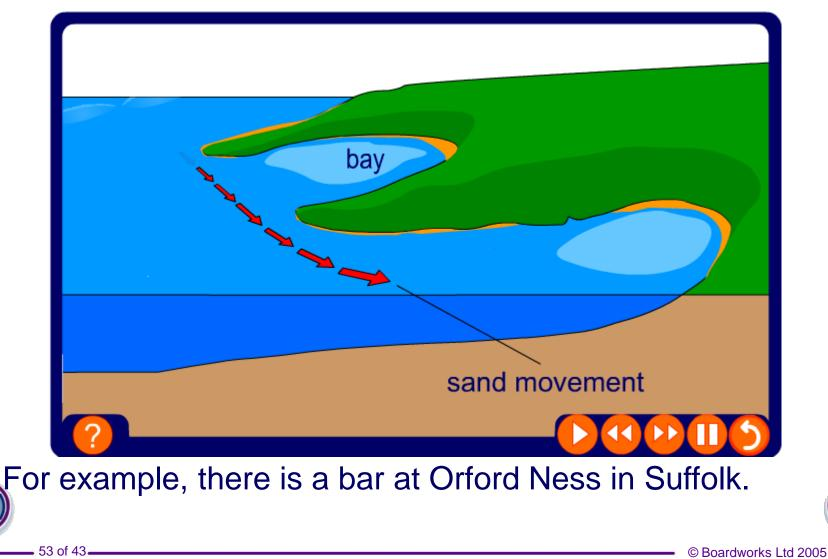
Name features X and Y.

© Boardworks Ltd 2005

What is a bar?



If a spit joins one part of the mainland to another it is called a **bar**.









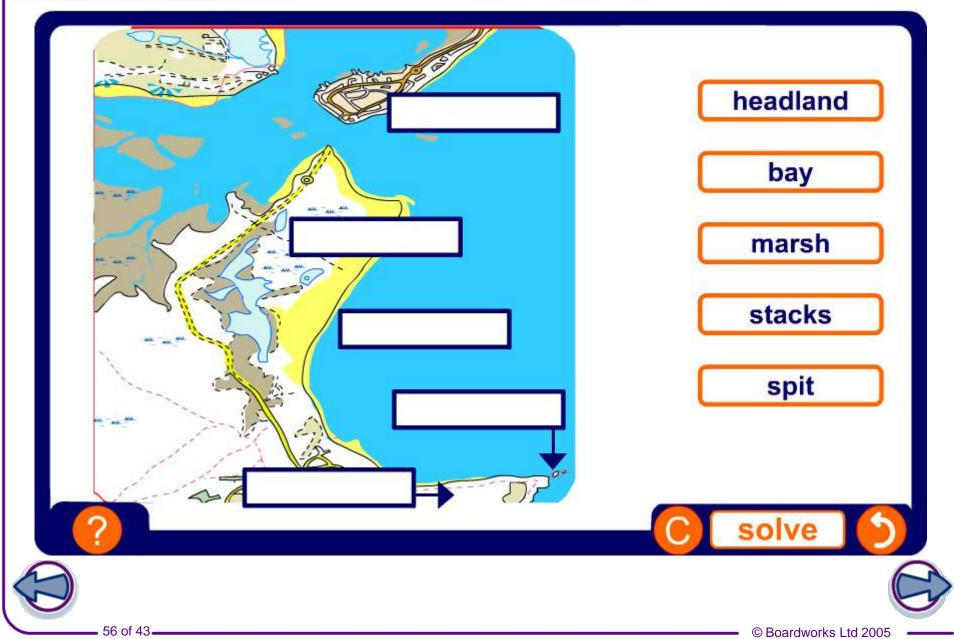




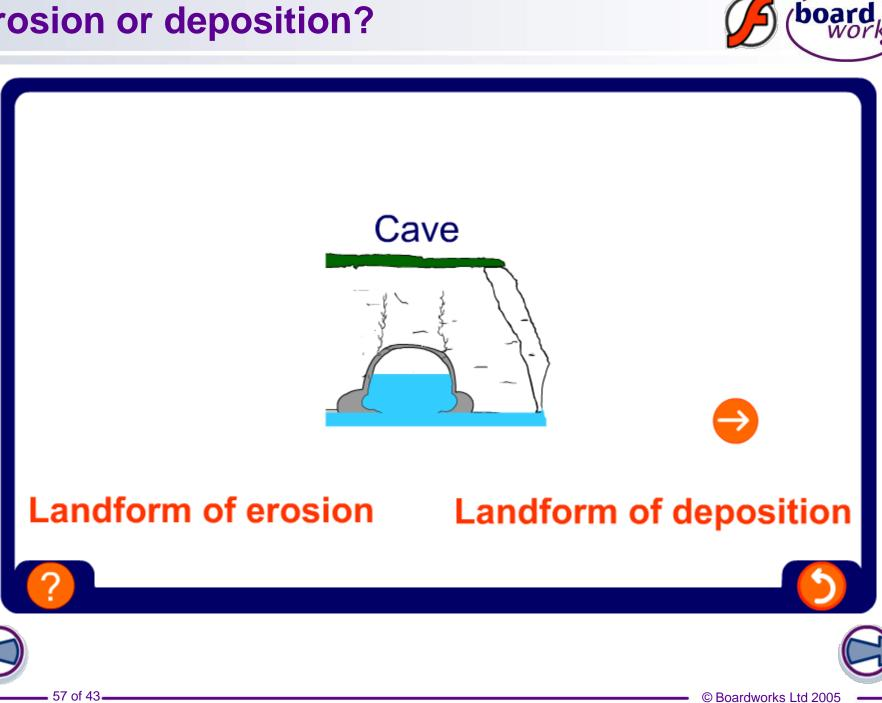
© Boardworks Ltd 2005 -

Coastal landforms in Studland



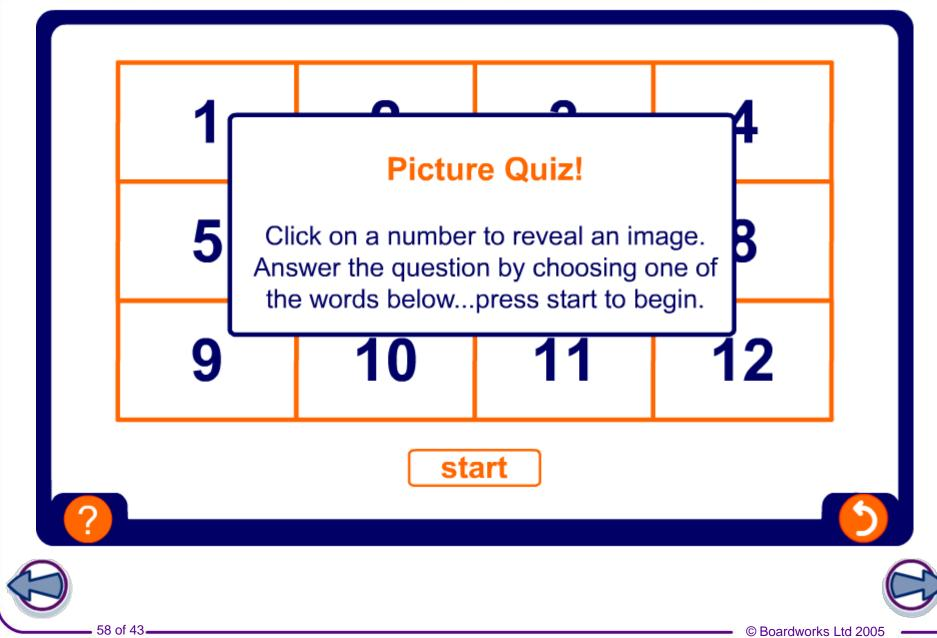






How much do you know about coasts?





Key Ideas



Waves are the result of the wind blowing over the sea. They break as they approach land.

- Swash and backwash describe the movement of a wave on the beach. Fetch is the distance that the wind has travelled.
- Sub-aerial processes such as weathering and mass movement occur on the cliff face.
- Coastal processes of erosion include hydraulic action, attrition, corrosion and abrasion.
- Landforms created by erosion include headlands and bays, caves, arches, stacks and stumps.
- Longshore drift is a method of coastal transport.
- Landforms created by deposition include beaches, spits, tombolos and bars.



